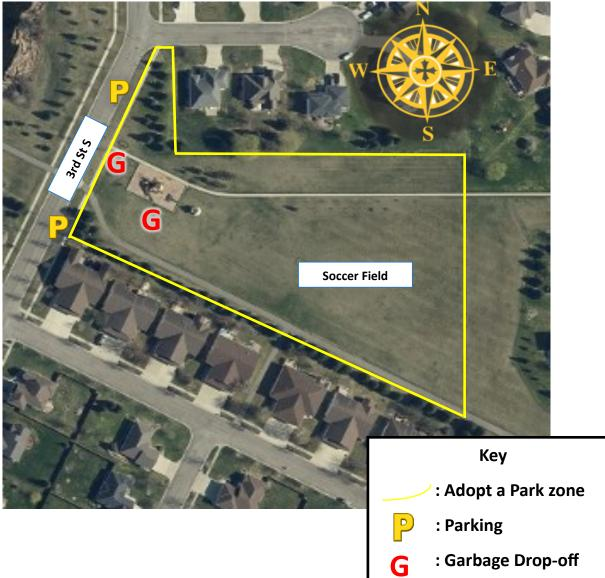


1300 15th Ave N | Moorhead, MN 56560 | 218.299.5340 moorheadparks.com | parkandrec@moorheadmn.gov

Adopt a Park: Allyson



Zone Details

The park runs from 3rd St S to the back end of the soccer field.

Recommended Parking: Parking is available along 3rd St S.

Adopted by:

Acres: 4



1300 15th Ave N | Moorhead, MN 56560 | 218.299.5340

Adopt a Park: Alm



Park runs from a western border of Elm St to the back end of

the tennis courts on the east side. 14th Ave serves as the southern border.

Recommended Parking: Parking is available along Elm St S.

Adopted by:

Acres: 2.5



1300 15th Ave N | Moorhead, MN 56560 | 218.299.5340

Adopt a Park: Angelas



Zone Details

Park runs from 2nd St S to the walk path at the northwest corner, with trees bordering its northern and southern boundaries.

Recommended Parking: Parking is available along 2nd St S.

Adopted by:

Acres: 2



1300 15th Ave N | Moorhead, MN 56560 | 218.299.5340

Adopt a Park: Arbor



Zone Details

Park runs from 30th St N to each end of the pond in the southern corner.

Recommended Parking: Parking is available along 30th St N.

Adopted by:

Acres: 2



1300 15th Ave N | Moorhead, MN 56560 | 218.299.5340

Adopt a Park: Arrowhead



The park is bordered by fencing on its eastern and northern boundaries with 6th Ave N on its southern end.

Recommended Parking: Parking is available along 6th Ave N.

Adopted by:

Zone Details

Acres: .5



1300 15th Ave N | Moorhead, MN 56560 | 218.299.5340

Adopt a Park: Belsly



Zone Details

The park is bordered by fencing and 12th St S.

Recommended Parking: Parking is available along 12th St S.

Adopted by:

Acres: .5



1300 15th Ave N | Moorhead, MN 56560 | 218.299.5340

Adopt a Park: Bennett



Zone Details

The park is bordered by 3rd Ave S, 17th St S, and 4th Ave S with trees and fencing on its eastern end.

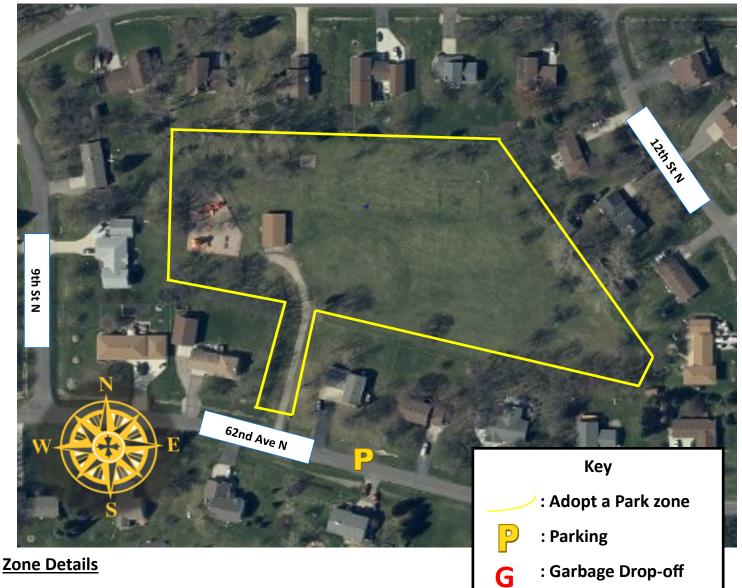
Recommended Parking: Parking is available along each of the streets around the park.

Adopted by:

Acres: 2



Adopt a Park: Brentwood Acres



The park is bordered by trees on all sides and has a walkway into the park from 62nd Ave N.

Recommended Parking: Parking is available along 62nd Ave N.

Adopted by:

Acres: 4.5



1300 15th Ave N | Moorhead, MN 56560 | 218.299.5340

Adopt a Park: Bridgeview/Original Homestead



The park is bordered by the Red River and runs through the trees next to the parking loop.

Recommended Parking: Parking is available in the 7th St N parking loop.

Adopted by:

Acres: 13.5



1300 15th Ave N | Moorhead, MN 56560 | 218.299.5340

Adopt a Park: Buland



The park is bordered by 18th St N, 13th Ave N, and 18 1/2 St N with trees on its southern border.

Recommended Parking: Parking is available along each of the streets around the park.

Adopted by:

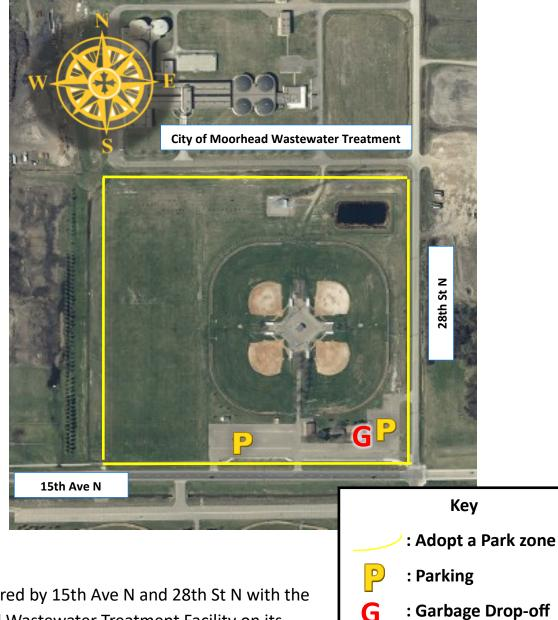
Zone Details

Acres: 1.5



1300 15th Ave N | Moorhead, MN 56560 | 218.299.5340

Adopt a Park: Centennial



Zone Details

The park is bordered by 15th Ave N and 28th St N with the City of Moorhead Wastewater Treatment Facility on its northern end.

Recommended Parking: Parking is available in the parking lots at the southern end of the ball diamonds.

Adopted by:

Acres: 34



1300 15th Ave N | Moorhead, MN 56560 | 218.299.5340

Adopt a Park: Crystal Creek



Zone Details

The park is bordered by Oakport St N and 51st Ave N with trees on its northernmost end.

Recommended Parking: Parking is available along Oakport St N.

Adopted by:

Acres: 1



1300 15th Ave N | Moorhead, MN 56560 | 218.299.5340

Adopt a Park: Evergreen Meadows



Zone Details

The park is bordered by 18th St N and has southern paths that have trees on either side.

Recommended Parking: Parking is available along 18th St N.

Adopted by:

Acres: 1.5



1300 15th Ave N | Moorhead, MN 56560 | 218.299.5340

Adopt a Park: Five Nine



Zone Details

The park is bordered by 9th St N and 5th Ave N with trees on its eastern end.

Recommended Parking: Parking is available along 5th Ave N.

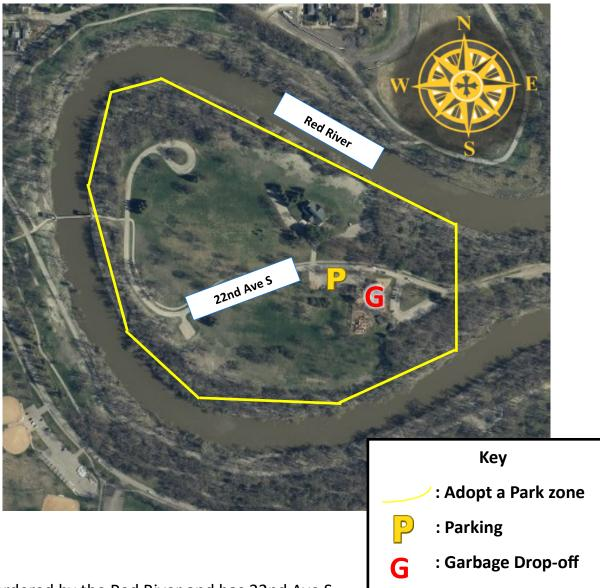
Adopted by:

Acres: .5



1300 15th Ave N | Moorhead, MN 56560 | 218.299.5340

Adopt a Park: Gooseberry Mound



The park is bordered by the Red River and has 22nd Ave S run throughout the site.

Recommended Parking: Parking is available in the parking lot along 22nd Ave S by the playground.

Adopted by:

Zone Details

Acres: 42



1300 15th Ave N | Moorhead, MN 56560 | 218.299.5340

Adopt a Park: Hampton



Zone Details

The park is bordered by Hunters Dr and Hampton Dr W with a pond in the center of the zone.

Recommended Parking: Parking is available along Hampton Dr W.

Adopted by:

Acres: 7.5



1300 15th Ave N | Moorhead, MN 56560 | 218.299.5340

Adopt a Park: Hansmann



The park is surrounded by 13th St N and 14th St N as well as 13th Ave N and 12th Ave N.

Recommended Parking: Parking is available all around the park.

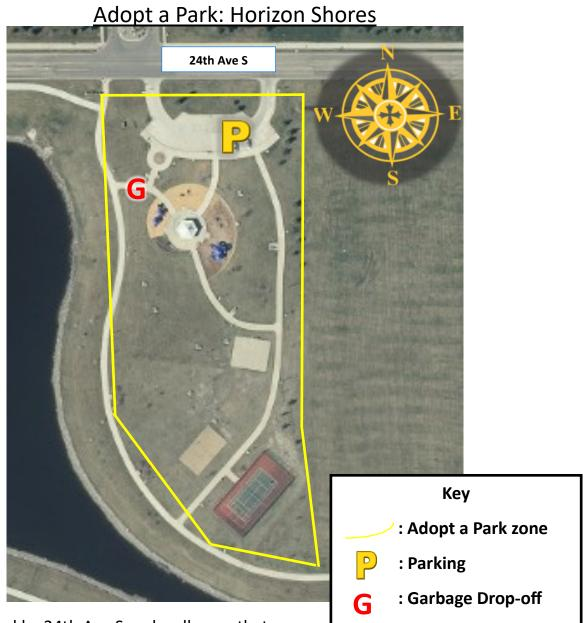
Adopted by:

Zone Details

Acres: 4.5



1300 15th Ave N | Moorhead, MN 56560 | 218.299.5340



Zone Details

The park is bordered by 24th Ave S and walkways that run along the pond.

Recommended Parking: Parking is available at the north end of the zone in the parking lot.

Adopted by:

Acres: 4



1300 15th Ave N | Moorhead, MN 56560 | 218.299.5340

Adopt a Park: Horn



The park is surrounded by trees and the river with a parking loop at the end of Rivershore Dr S.

Recommended Parking: Parking is available in the loop at the end of Rivershore Dr S.

Adopted by:

Zone Details

Acres: 8.5



1300 15th Ave N | Moorhead, MN 56560 | 218.299.5340

Adopt a Park: Johnson Farms



The park is surrounded by Johnson Dr, 14th St S, 16th St S,

and 40th Ave S, with housing and trees as the zone boundaries.

Recommended Parking: Parking is available all around the park.

Adopted by:

Acres: 7



1300 15th Ave N | Moorhead, MN 56560 | 218.299.5340

Adopt a Park: Knapp



Zone Details

The park is bordered by 5th St S and 6th St S with trees and fencing on the northern and southern ends.

Recommended Parking: Parking is available along 6th St S.

Adopted by:

Acres: .5



1300 15th Ave N | Moorhead, MN 56560 | 218.299.5340



Adopt a Park: Lamb

Zone Details

The park is bordered by 12th Ave S, 14th Ave S, 13th St S, and 14th St S.

Recommended Parking: Parking is available along 13th St S and 14th Ave S.

Adopted by:

Acres: 4



1300 15th Ave N | Moorhead, MN 56560 | 218.299.5340

Adopt a Park: M.B. Johnson



The park is bordered by 11th St N and the Red River.

Recommended Parking: Parking is available in the parking lots upon entering the park.

Adopted by:

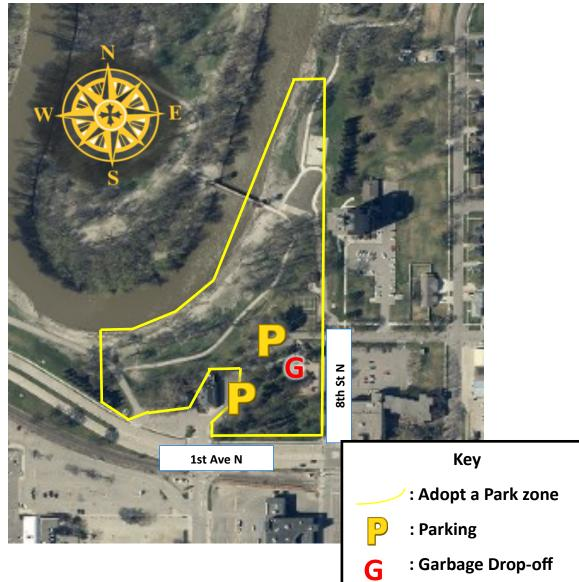
Zone Details

Acres: 110



1300 15th Ave N | Moorhead, MN 56560 | 218.299.5340

Adopt a Park: W.H. Davy



Zone Details

The park is bordered by 1st Ave N and 8th St N with the Red River running along its western edge.

Recommended Parking: Parking is available in the parking lots by the playground.

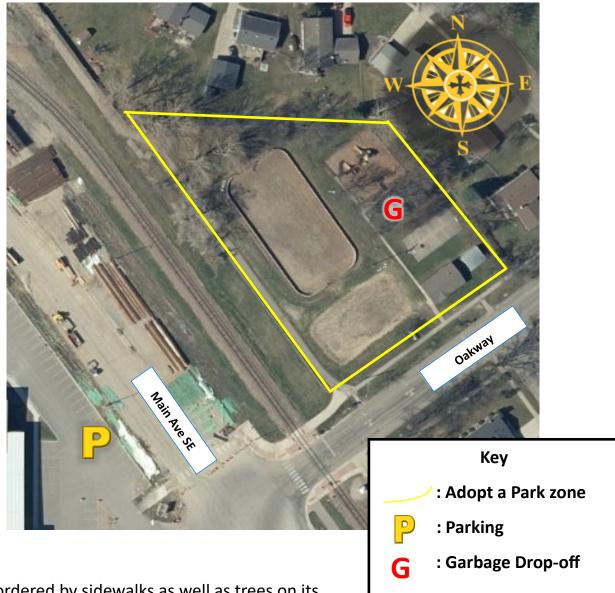
Adopted by:

Acres: 8.5



1300 15th Ave N | Moorhead, MN 56560 | 218.299.5340

Adopt a Park: Morningside



The park is bordered by sidewalks as well as trees on its northern end.

Recommended Parking: Parking is available in the Cullen Hockey Center parking lot.

Adopted by:

Zone Details

Acres: 1.5



1300 15th Ave N | Moorhead, MN 56560 | 218.299.5340



Zone Details

The park is bordered on all ends by 7th and 8th Ave N, as well as 18th and 19th St N.

Recommended Parking: Parking is available on 8th Ave N as well as 18th St N.

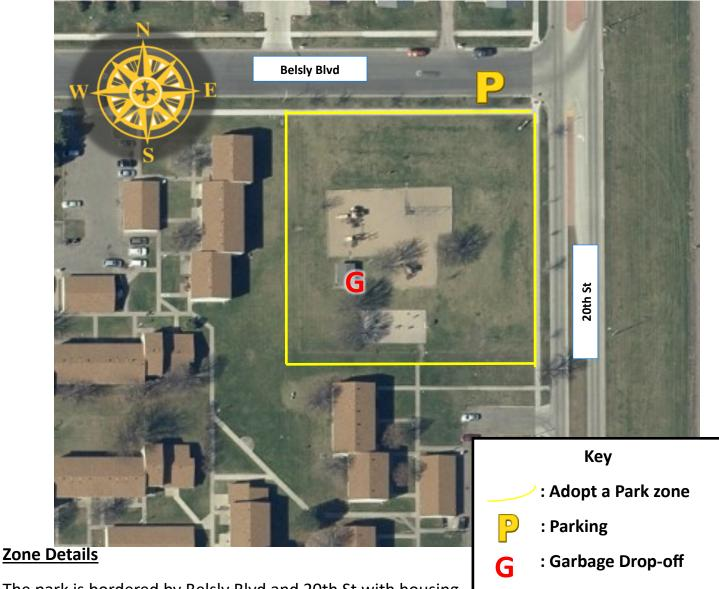
Adopted by:

Acres: 2



1300 15th Ave N | Moorhead, MN 56560 | 218.299.5340

Adopt a Park: Queens



The park is bordered by Belsly Blvd and 20th St with housing on its southern and western ends.

Recommended Parking: Parking is available on Belsly Blvd.

Adopted by:

Acres: 1



1300 15th Ave N | Moorhead, MN 56560 | 218.299.5340

Adopt a Park: Ridgewood



Zone Details

The park is bordered by Ridgewood Blvd and 32nd St S with fencing and trees also serving as a border on the southern end.

Recommended Parking: Parking is available in the parking lot off of 32nd St S.

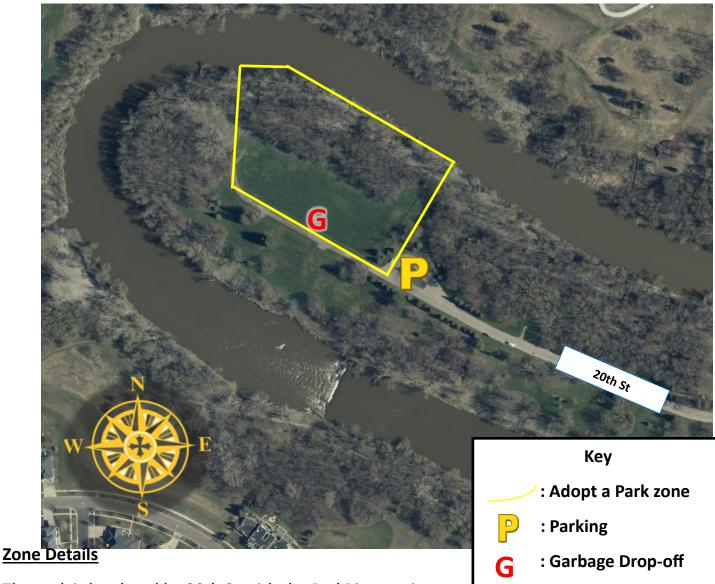
Adopted by:

Acres: 6.5



1300 15th Ave N | Moorhead, MN 56560 | 218.299.5340

Adopt a Park: River Oaks



The park is bordered by 20th St with the Red River on its northern end.

Recommended Parking: Parking is available at the end of 20th St.

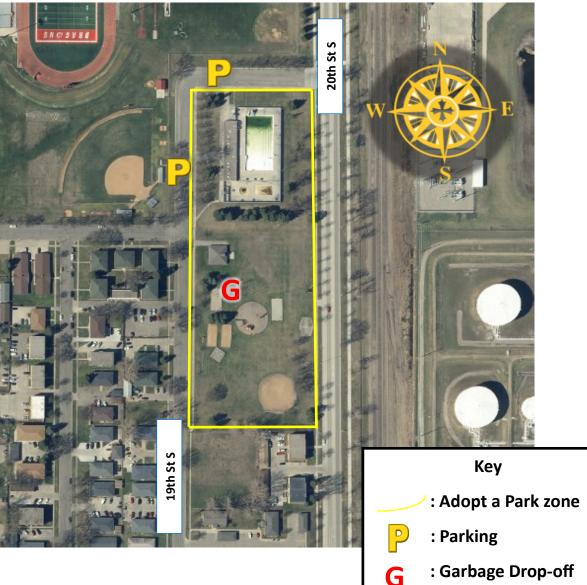
Adopted by:

Acres: 1



1300 15th Ave N | Moorhead, MN 56560 | 218.299.5340

Adopt a Park: Romkey



Zone Details

The park is bordered by 19th and 20th St S with trees on its southern end.

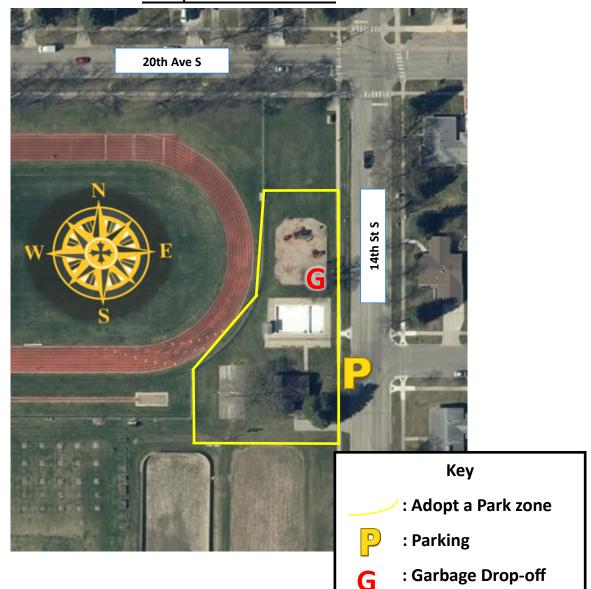
Recommended Parking: Parking is available in parking lot along 19th St S.

Adopted by:

Acres: 7



1300 15th Ave N | Moorhead, MN 56560 | 218.299.5340



Adopt a Park: South

Zone Details

The park is bordered by 14th St S and track fencing.

Recommended Parking: Parking is available on 14th St S.

Adopted by:

Acres: 1



1300 15th Ave N | Moorhead, MN 56560 | 218.299.5340

Adopt a Park: Southside Regional



The park is bordered by 20th St and 23rd St S as well as 40th Ave S.

Recommended Parking: Parking is available in parking lot off of 23rd St S.

Adopted by:

Acres: 100



1300 15th Ave N | Moorhead, MN 56560 | 218.299.5340

Adopt a Park: Stonemill



Zone Details

The park is bordered by 45th Ave S with housing and fences also serving as boundaries.

Recommended Parking: Parking is available on 45th Ave S.

Adopted by:

Acres: 1.5



1300 15th Ave N | Moorhead, MN 56560 | 218.299.5340

Adopt a Park: The Meadows



Zone Details

The park is bordered by 12th Ave S and 34th St S with the 11th Ave S parking loop on its northern end.

Recommended Parking: Parking is available in the 11th Ave S parking loop.

Adopted by:

Acres: 1



1300 15th Ave N | Moorhead, MN 56560 | 218.299.5340

Adopt a Park: Townsite



The park is bordered by 3rd and 4th Ave S as well as 10th St

S.

Recommended Parking: Parking is available in the parking lot on the parks western end.

Adopted by:

Zone Details

Acres: 1.5



1300 15th Ave N | Moorhead, MN 56560 | 218.299.5340

Adopt a Park: Viking Ship



Zone Details

The park is bordered by 1st Ave N and the Red River with the Hjemkomst Center on the eastern end.

Recommended Parking: Parking is available in the Hjemkomst Center parking lot.

Adopted by:

Acres: 11



1300 15th Ave N | Moorhead, MN 56560 | 218.299.5340

Adopt a Park: Village Green East



Zone Details

The park is bordered by Village Green Dr and housing on all other sides.

Recommended Parking: Parking is available on Village Green Dr.

Adopted by:

Acres: 2



1300 15th Ave N | Moorhead, MN 56560 | 218.299.5340

Adopt a Park: Village Green



Zone Details

The park is bordered by 30th Ave S and 33rd Ave S with housing on its western end.

Recommended Parking: Parking is available in the parking lot off of 30th Ave S.

Adopted by:

Acres: 7



1300 15th Ave N | Moorhead, MN 56560 | 218.299.5340



Zone Details

The park is bordered by housing on its western end with sidewalks outlining the northeastern end.

Recommended Parking: Parking is available on 38th Ave S.

Adopted by:

Acres: 14



1300 15th Ave N | Moorhead, MN 56560 | 218.299.5340

Adopt a Park: Voll

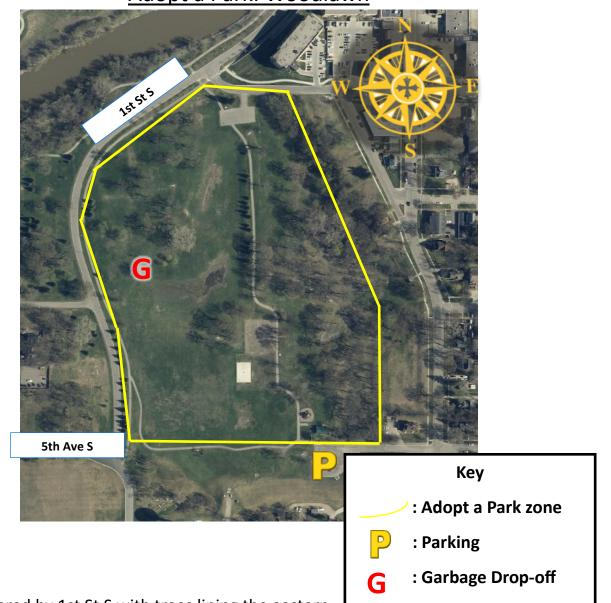


The park is bordered by Fairway Dr and Country Club Pkwy with housing and trees on the northern and southern ends.

Recommended Parking: Parking is available on Fairway Dr and Country Club Pkwy.



1300 15th Ave N | Moorhead, MN 56560 | 218.299.5340



Adopt a Park: Woodlawn

The park is bordered by 1st St S with trees lining the eastern border of the park.

Recommended Parking: Parking is available in the parking lot off of 5th Ave S.

Adopted by:

Zone Details

Acres: 24